UPDATING AND ENHANCEMENT

OF THE BIMSTEC
TRANSPORT INFRASTRUCTURE
AND LOGISTICS STUDY

Final Report June 2014





Creative Commons Attribution 3.0 IGO license (CC BY 3.0 IGO)

© 2016 Asian Development Bank 6 ADB Avenue, Mandaluyong City, 1550 Metro Manila, Philippines Tel +63 2 632 4444; Fax +63 2 636 2444 www.adb.org

Some rights reserved. Published in 2016. Printed in the Philippines.

ISBN 978-92-9257-137-5 (Print), 978-92-9257-138-2 (e-ISBN) Publication Stock No. RPT157680-2

Cataloging-In-Publication Data

Asian Development Bank.

Updating and enhancement of the BIMSTEC transport infrastructure and logistics study: Final report. Mandaluyong City, Philippines: Asian Development Bank, 2016.

1, ???. 2. ???. 3. ???. I. Asian Development Bank.

The views expressed in this publication are those of the authors and do not necessarily reflect the views and policies of the Asian Development Bank (ADB) or its Board of Governors or the governments they represent.

ADB does not guarantee the accuracy of the data included in this publication and accepts no responsibility for any consequence of their use. The mention of specific companies or products of manufacturers does not imply that they are endorsed or recommended by ADB in preference to others of a similar nature that are not mentioned.

By making any designation of or reference to a particular territory or geographic area, or by using the term "country" in this document, ADB does not intend to make any judgments as to the legal or other status of any territory or area.

This work is available under the Creative Commons Attribution 3.0 IGO license (CC BY 3.0 IGO) https://creativecommons.org/licenses/by/3.0/igo/. By using the content of this publication, you agree to be bound by the terms of this license.

This CC license does not apply to non-ADB copyright materials in this publication. If the material is attributed to another source, please contact the copyright owner or publisher of that source for permission to reproduce it. ADB cannot be held liable for any claims that arise as a result of your use of the material.

Attribution—In acknowledging ADB as the source, please be sure to include all of the following information: Author. Year of publication. Title of the material. © Asian Development Bank [and/or Publisher]. URL. Available under a CC BY 3.0 IGO license.

Translations—Any translations you create should carry the following disclaimer:

Originally published by the Asian Development Bank in English under the title [title] © [Year of publication] Asian Development Bank. All rights reserved. The quality of this translation and its coherence with the original text is the sole responsibility of the [translator]. The English original of this work is the only official version.

Adaptations—Any adaptations you create should carry the following disclaimer:

This is an adaptation of an original Work © Asian Development Bank [Year]. The views expressed here are those of the authors and do not necessarily reflect the views and policies of ADB or its Board of Governors or the governments they represent. ADB does not endorse this work or guarantee the accuracy of the data included in this publication and accepts no responsibility for any consequence of their use.

Please contact publications@adb.org if you have questions or comments with respect to content, or if you wish to obtain copyright permission for your intended use that does not fall within these terms, or for permission to use the ADB logo.

Notes:In this publication, "\$" refers to US dollars. Corrigenda to ADB publications may be found at: http://www.adb.org/publications/corrigenda



Contents

Figure and Tables	iv
Abbreviations	٧
Introduction	1
Assessment of Existing BTILS Policies and Strategies	3
Recommended BIMSTEC BTILS Policies and Strategies 2014–2020	4
Proposed BIMSTEC Priority Infrastructure Projects 2014-2020	12
Implementation Indicators	17
BIMSTEC Transport Infrastructure and Logistics Plan 2014–2020	21
Monitoring Framework	27
Institutional Framework for BTILS Implementation	28
Potential BTILS Development Theme	30
Appendix 1: BIMSTEC Phase I Long List of Transport Infrastructure Projects	
and Other Relevant Ongoing Projects	33
Appendix 2: Sample Monitoring Framework	38

Figure and Tables

Figu	re	
	Key BIMSTEC Trade Routes	31
Tabl	es	
1	Proposed Short List of BIMSTEC Priority Projects, 2014–2020	15
2	Roads: Policy and Strategy Linkages of Priority Projects	17
3	Road Transport: Policy and Strategy Linkages of Priority Projects	18
4	Rail: Policy and Strategy Linkages of Priority Projects	19
5	Maritime: Policy and Strategy Linkages of Priority Projects	19
6	Aviation: Policy and Strategy Linkages of Priority Projects	20
7	Trade Facilitation: Policy and Strategy Linkages of Priority Projects	20
8	BIMSTEC Transport Infrastructure and Logistics Action Plan 2014–2020	23

Abbreviations

ADB - Asian Development Bank

BIMSTEC - Bay of Bengal Initiative for Multi-Sectoral Technical and Economic

Cooperation

BTILS - BIMSTEC Transport Infrastructure and Logistics Study

ICD – inland clearance depotICP – integrated check post

ICT – information and communication technology

LCC – low-cost carrier
NH – National Highway

SAARC – South Asian Association for Regional Cooperation
 SASEC – South Asia Subregional Economic Cooperation

Introduction

The Bay of Bengal Initiative for Multi-Sectoral Technical and Economic Cooperation (BIMSTEC) was established as an interregional grouping in June 1997 to promote free trade within the region, increase cross-border investment and tourism, and promote technical cooperation. Its seven-country membership comprises Bangladesh, Bhutan, India, Myanmar, Nepal, Sri Lanka, and Thailand. Since its inception in 2014, the BIMSTEC Secretariat has been responsible for the overall coordination and monitoring of activities in place of the BIMSTEC Working Group in Bangkok, Thailand, which was the only established mechanism in the absence of the Secretariat.

The BIMSTEC Transport Infrastructure and Logistics Study (BTILS) was an outgrowth of demand stated at the 51st meeting of the BIMSTEC Working Group held in Bangkok, Thailand in July 2005. The resulting BTILS project was agreed and commissioned in February 2007, with commencement in April 2007. The study was completed with Asian Development Bank (ADB) funding in November 2007 and the 12th BIMSTEC Ministerial Meeting in December 2009 endorsed the final report and its recommendations.

The BIMSTEC Working Group recognized in March 2011 that since the BTILS had been undertaken in 2007 there had been significant changes, both in relation to global and intra-regional trade and in the respective national and regional transport environments. The working group requested ADB to conduct an update and enhancement of the BTILS reflecting these changes and extending the planning time frame forward to 2020, including assessing the future effect of the various trade-related initiatives impacting the region.

The overall study was expected to generate four key outputs:

- a profile of the transport and logistics environment in the Member States, focusing
 on international connectivity, both among the BIMSTEC Member States and their
 access to external markets (Phase I);
- recommendations on future BIMSTEC policies and strategies designed to enhance connectivity and promote the development of intra-BIMSTEC trade (Phase II);
- identification of relevant "hard" and "soft" infrastructure projects whose realization would enhance BIMSTEC connectivity and trade (Phases I and II); and
- recommendations on an effective institutional mechanism to monitor and facilitate the implementation of the agreed BIMSTEC policies, strategies, and priority projects (Phase II).

The study has consisted of three distinct phases, each one ending with a workshop attended by the relevant BIMSTEC representatives from each of the Member States:

Inception Phase May 2013;

Phase I June-December 2013; and
 Phase II January-May 2014.

Phase I of the project commenced in early June 2013. The first objective was to update the original *BTILS Interim Report* based on the inclusion of developments that had occurred in the intervening period (2007–2013), and thus reflect the current situation of each transport mode in the Member States. The second objective was to identify relevant national transport and logistics programs that were designed to develop the region's transport environment, in the form of the "hard" and "soft" infrastructure initiatives planned for implementation between 2014 and 2020, or at least up to the respective limits of existing national plans. The third objective was to highlight potential projects post-2020 that could have longer-term implications in relation to future BIMSTEC interconnectivity.

The Phase I report was structured and presented in a manner that allowed it to be used as a comprehensive regional transport "database" from which updated BIMSTEC policies and strategies could be developed. It reflected the changing needs of the regional transport and logistics environment, identifying key projects in pursuing the goal of enhanced regional connectivity and the promotion of intra-regional trade. The report, in addition to its comprehensive database function, represented a transparent audit trail to the recommendations contained in the Phase II report. The draft Phase I report was presented and endorsed at the Phase I workshop held in Mae Sot, Thailand in March 2014.

The Phase II report was designed to provide: (i) proposals on future policies and strategies; (ii) identification of BIMSTEC priority projects; (iii) a monitoring framework for the implementation of the policies and strategies; (iv) an action plan; and (v) an institutional structure to assist in taking the study outputs forward. The draft Phase II report was presented and endorsed at the Phase II workshop held in Dhaka, Bangladesh in May 2014. In effect, the workshop participants discussed the contents of the report, and the resulting agreement on its contents translated the report's proposals into recommendations to be forwarded to the appropriate BIMSTEC authorities for later endorsement. This final report concentrates on the results of the Phase II report, as these represent the core outputs of the study. A final workshop was held in Delhi, India in July 2014 to approve the contents of the draft final report for future endorsement at a later meeting of BIMSTEC senior officials.

Assessment of Existing BTILS Policies and Strategies

One of the primary objectives of the Updating and Enhancement of the BIMSTEC Transport Infrastructure and Logistics Study (BTILS II) was to ensure that the existing policies and strategies remain relevant to the present and future regional connectivity needs. The initial BTILS in 2007 was the first time BIMSTEC as an economic cooperation organization had developed such policies and strategies for a particular sector. Therefore, it was somewhat experimental in nature, using the inputs of the BIMSTEC Technical Advisors Committee that had been formed for the original BTILS study.

It was recognized there was a need to initially review these existing BTILS policies and strategies to identify what progress had been achieved in their implementation. The assessment not only highlighted the successes to date, but also identified where implementation had been delayed or where changes in the transport environment have made the proposed policy or strategy either unrealistic or not applicable. It was appreciated that the success or otherwise of the policies and strategies was predominantly the result of the implementation of national programs, plus some regional initiatives being supported by development partners. For a variety of reasons, BIMSTEC has not yet been able to fulfill its remit as an acknowledged regional pressure group or lobbyist in the development of regional transport cooperation between the member states. Thus, it is unlikely that BIMSTEC was the reason behind either the achievements or lack of progress in executing the existing policies and strategies. Nonetheless, as BIMSTEC develops in 2014 with its own secretariat, it will increasingly be in a position to influence and promote sector development to the benefit of its combined membership. To accomplish this will require transport and trade facilitation policies and strategies that are relevant, realizable, and measurable.

A detailed assessment of each of the existing policies and strategies was undertaken. The overall conclusions were broadly as follows:

- In the road sector there has been only limited progress and some policy revisions are required:
- In the road transport sector there has been no significant improvement and therefore some revisions would appear appropriate:
- In the rail sector there has been some progress in Bangladesh, but some of the original policies may not be valid as reflected by the lack of progress:
- In the maritime sector there has been progress, especially at Colombo, and most of the policies remain valid:
- In aviation there has been significant progress, but some of the original policies may have been too operationally or technically oriented to be adopted as BIMSTEC policies and strategies:

- In trade facilitation there has been appreciable progress and most of the original policies remain valid; and
- In logistics there has been no progress on the specific policies and these would need revision if they are to remain valid.

Recommended BIMSTEC BTILS Policies and Strategies 2014-2020

The development of policies and strategies as part of the original BTILS program was intended to establish BIMSTEC's position as a development body with respect to the regional transport environment at that time, sector by sector, and to indicate how it would expect to see the sectors evolve to the benefit of BIMSTEC's overall regional development remit. With the major changes in the transport environment since then, there is a need to recommend updated policies and strategies that not only reflect the nature of that market evolution but can be supported by the potential changes within BIMSTEC's institutional structure and its expected growing influence as a key regional development forum. Changes in approach are required to ensure:

- a higher level of implementation of the policies and strategies during the period 2014-2020, in order to be able to publicly demonstrate BIMSTEC's success in influencing positive change in the various modal sectors;
- greater progress in implementation of the agreed policies and strategies, thus demonstrating a sustained enhancement of the region's transport environment towards meeting BIMSTEC's overall published aims and purposes; and
- minimization or elimination of policies and strategies that may be particularly difficult to realize, and which potentially could create a negative image of BIMSTEC's ability to influence change.

A key issue emanating from the policy and strategy assessment was the difficulty in measuring achievements in relation to the existing policies and strategies, because there were no specific indicators linked to implementation. This caveat suggested that when developing the new policies and strategies, relevant indicators should be included to enable progress to be measured in the future. This will assist BIMSTEC in publicizing its regional cooperation achievements by enabling it to demonstrate the organization's ability to deliver preset targets and to focus its influence on resolving strategies that may be failing to perform as anticipated.

The policies and, to a certain extent, strategies will always tend to be generic, especially when attempting to maximize the inclusivity of seven Member States that differ appreciably in, among others, size, level of development, cultures, languages, and economies. This very diversity, which is emphasized by BIMSTEC as providing its regional uniqueness, inevitably results in developing policies and strategies in a manner intended to maximize the commonality of interests. The proposed indicators could be used to provide the necessary specificity to confirm the relevance of that particular policy or strategy in relation to the achievement of BIMSTEC's aims, as well as the role of individual member states.

The logical framework applied in developing the updated policies and strategies was based on the following:

- issues—identification of key difficulties in the regional transport and trade facilitation environment highlighted in Phase I of the study that should be addressed by specific policies;
- policies—statements of intent designed to guide actions toward the achievement of BIMSTEC's overall aims and purposes;
- strategies—approaches to be adopted in implementing the agreed policies; and
- indicators—developments that represent a manifestation of a particular strategy and can be used to measure progress in its implementation.

This structured approach was based on the need to have a transparent interrelationship between the proposed sector policies and BIMSTEC's core aims and purposes, as defined in the Bangkok Declaration, and to link the strategies directly back to the relevant policies. Another concern emanating from the assessment was the overall number of policies and strategies. It was considered unlikely that BIMSTEC would be in a position to influence and/or monitor such a large number of policies and strategies concurrently, even with the proposed secretariat and any agreed technical support. In addition, the more policies and strategies adopted, the greater the potential for dilution of focus. It was therefore decided to adopt a smaller number of policies and strategies to concentrate on and monitor, especially as BIMSTEC has 13 other priority sectors.

In the Phase II report, the key issues in each of the transport sectors were summarized and the resulting areas where BIMSTEC policies and strategies may be needed were identified. Each of these areas was then discussed to provide an audit trail to the formulation of the policies and strategies. This condensed final report summarizes the issues identified for each transport sector, together with the resulting recommended policies and strategies.

Road Policies and Strategies

Roads represent the dominant transport infrastructure used in all of the BIMSTEC Member States. They not only represent the primary means of domestic connectivity, but are also the main conduit for the movement of intra-BIMSTEC trade, either directly through land borders or via their connectivity to the seaports. The profile of the road situation in the Phase I report highlighted the major variations in road density and connectivity between the Member States. While all countries are members of the Asian Highway initiative, only India and Thailand at this stage have major Asian Highway Class I highway networks, though such highways in the northeastern states of India are still under development. Bangladesh and Sri Lanka have plans to develop Class I networks, but Bhutan, Myanmar, and Nepal are expected to be mainly reliant on Class II and III roads in the policy period, especially in relation to connectivity with their neighbors, due to the difficult mountainous terrain.

Based on the current situation described in the Phase I report and the assessment of existing policies and strategies, the key residual issues needing to be addressed were identified as follows:

- upgrading of border linkages, including improving access to the maritime borders (ports);
- enhancement of the arterial road links carrying significant volumes of intra-BIMSTEC trade; and
- coordination in the scheduling of road programs to assist in enhancing connectivity among the member states.

The recommended policies and strategies designed to address these specific issues are as follows:

Upgrading of Border Roads

Policy: Border roads between BIMSTEC Member States should be upgraded consistent with the existing and projected future volumes of traffic expected to use that border connection, thus helping to promote increased intra-BIMSTEC trade.

Strategy: BIMSTEC will encourage Member States to include and prioritize projects to upgrade access roads to the main BIMSTEC border crossings within their national road development plans, as well as promote such investments in relevant development forums.

Upgrading of Port Access Roads

Policy: Road connectivity at the main BIMSTEC ports should be enhanced between the port gate and the connecting road networks to eliminate congestion on port access roads, thus helping to reduce transaction costs associated with trade, including for intra-BIMSTEC traffic.

Strategy: BIMSTEC will encourage Member States to include the upgrading or construction of dedicated port access roads in their national road development plans in situations where there is congestion on the existing access roads or where new ports are being developed.

Enhancement of Arterial Links to Borders and Ports

Policy: Road linkages between the BIMSTEC concentrations of trade supply and demand and the land and sea borders should be accorded high priority in national road transport plans, thus expediting intra-BIMSTEC trade movements and reducing transaction costs.

Strategy: BIMSTEC will encourage Member States to prioritize road developments along the key national arterial routes that represent the region's main existing and potential trade corridors while also allowing landlocked countries access to transit countries' road network for transport and transit of cargo to-and-from the seaports.

Coordination of Road Programs

Policy: For BIMSTEC to become more physically integrated it is important that Member States coordinate their road planning to enhance the region's connectivity as part of their national planning mechanisms, thus supporting joint efforts to develop complementary road planning.

Strategy: BIMSTEC will encourage Member States to exchange information on their national road development programs and establish a mechanism for the effective exchange of relevant road planning data to facilitate future coordination of road investments.

Road Transport Policies and Strategies

International transport in the BIMSTEC region consists predominantly of domestic transport operations that interface at, or are adjacent to, the international borders. Thailand is the only BIMSTEC country with an identifiable international road transport sector, but as yet there is no negotiated agreement between Thailand and Myanmar finalized under the Greater Mekong Subregion Cross-Border Transport Agreement. Indian transporters are permitted to carry goods to and from inland Bhutan and Nepal, and Bhutanese and Nepali transporters can collect or deliver goods in India or at the Indian ports under bilateral arrangements. Foreign transporters are not permitted to enter either Bangladesh or Myanmar, other than to border transfer points. Sri Lanka being an island has no international road transport requirements.

The need to transfer cargo at the international borders results in higher transaction costs, particularly for the importing country. The development of through transport would improve transport efficiency and lower trade costs. The recommended policy and strategy to address this issue is as follows:

Implement Through Transport Agreements

Policy: BIMSTEC recognizes the need to develop through-transport agreements between BIMSTEC Member States and with their neighbors in order to reduce transport costs and to facilitate and promote intra-regional trade to the overall benefit of the Member States.

Strategy: BIMSTEC will encourage Member States to develop transport access agreements with their neighbors wherever possible, based on either limited or unlimited access, and will support subregional initiatives designed to encourage such through-transport arrangements.

Rail Policies and Strategies

In the BTILS there were five rail issues with policies and their associated strategies. While there has been some progress in capacity development in Bangladesh arising from line improvements and new rolling stock, there has been no significant progress regarding any of the other issues. Unfortunately, the reality is that rail is becoming less important to intra-BIMSTEC transport, rather that growing, and any pro-environmental factors favoring the more extensive use of rail are unlikely to appreciably change this scenario. This situation suggests the need to adopt a more cautious approach to selecting future BIMSTEC policies and strategies, as the chances of successful implementation appear less certain.

A key aspect in policy selection was that each of the rail networks operates independently. There is limited evidence to suggest commonality of issues with respect to international services, and therefore development of a regional dimension to rail infrastructure is difficult. One approach in identifying common themes has been to examine the "long list" of projects identified in the Phase I report (Appendix 1), which indicates the future plans of the various national rail organizations. Two areas of commonality are rail connectivity with the landlocked countries and to the key seaports. The recommended policies and strategies designed to address these specific issues are as follows:

Rail Connectivity to Landlocked Countries

Policy: BIMSTEC recognizes the specific connectivity requirements of the landlocked Member States and supports their need for modal alternatives, where viable, in order to promote intra-BIMSTEC trade and social development along the borders of the respective Member States.

Strategy: BIMSTEC will encourage the development of rail links between India and the landlocked Member States of Bhutan and Nepal.

Enhanced Rail Connectivity between Ports and Their Hinterland

Policy: BIMSTEC Member States require enhanced rail accessibility to their main ports to support the growth in intra-regional trade and to encourage economic and social development at inland locations.

Strategy: BIMSTEC will encourage Member States to prioritize rail access to new and existing ports, especially for the movement of bulk and semi-bulk cargoes and the transit of container raffic between the ports and inland clearance depots (ICDs).

Maritime Policies and Strategies

Maritime transport already plays an important role in trade in all BIMSTEC Member States directly or indirectly (in the case of the landlocked Member States). The majority of each country's international trade, except in the case of Bhutan and Nepal, is carried by sea. Indications are also that most intra-BIMSTEC trade in tonnage terms is currently carried by sea due to the combination of the physical constraints to land connectivity, the lower unit costs of maritime transport compared with that of long-distance road transport, the types of goods being traded, and the concentration of supply and demand along seaboards, among others. Even in trade between India and the landlocked member states, this traffic often includes significant re-exports of goods that originally came through the Indian ports. This situation clearly indicates that maritime transport, and in particular seaports, will have an important role in the future transport development of the BIMSTEC region.

Analysis of the current port environment in the Phase I report suggested there were two residual key areas of concern that were common to several countries and therefore could be considered as having a regional dimension: (i) access to deeper water to enable larger vessels to call, and (ii) the container handling performance at some of the key ports in the Bay of Bengal. The recommended policies and strategies designed to address these specific issues are as follows:

Development of Deeper Water Ports

Policy: BIMSTEC recognizes the need for deeper water ports in the northern parts of the Bay of Bengal and the Andaman Sea to accommodate larger container feeder vessels, in order to facilitate trade and promote economic development in the vicinity of port complexes.

Strategy: BIMSTEC will actively promote the development of new ports in the Member States and the expansion of existing harbor infrastructure designed to increase the capacity of the region's ports to handle the anticipated growth in container traffic.

Container Handling at Bay of Bengal Ports

Policy: BIMSTEC recognizes the importance of container shipping and the need for ports to continue investing in modern container handling equipment to ensure raising terminal handling performance to help in supporting the enabling environment for rapid economic development.

Strategy: BIMSTEC will encourage the port sector to invest in additional container handling equipment, commensurate with demand and the need to raise handling performance to be compatible with global "best practice" standards.

Inland Waterways Policies and Strategies

The BTILS in 2007 did not include specific policies and strategies related to the development of inland waterway transport. There were a number of reasons for this situation, the main ones being: (i) the lack of clarity in relation to firm development programs at that time; (ii) that this form of transport was only applicable to three Member States—Bangladesh, India, and Myanmar; and (iii) that the mode was principally used for domestic rather than international transport. Its penetration of the international sector was relatively minimal and mainly restricted to lighterage operations and the carriage of low-value products, such as aggregates and some cereals and rice. In essence, the situation remains almost unchanged. While BIMSTEC as a promoter of regional economic development supports all forms of transport development, at this stage the inland waterways and related development issues are not considered sufficiently encompassing of overall transport activities in the Member States to support the need for individual modal policies and strategies.

Aviation Policies and Strategies

Aviation is probably the most dynamic of the transport modes in recent years and has the highest profile internationally. This situation has to a large extent been driven by the rapid growth in low-cost carrier (LCC) operations and the increasing numbers of such carriers. In addition, the growing wealth of the region and improved access to flights has substantially increased overall levels of demand, even for the legacy carriers. In the context of this study, the focus has been on infrastructure—and therefore airports and their ability to handle this continued growth—rather than in relation to the carriers, who are increasingly coming from the private sector.

The most critical issue remaining from the initial BTILS recommendations is the continued expansion of airport capacity for both passengers and freight. There are major programs for airport development in all seven Member States and therefore it is clearly an area where BIMSTEC should have some policy. An additional issue of common interest is the development of the LCC market, where high annual growth rates have continued, despite sometimes difficult economic conditions. The recommended policies and strategies designed to address these specific issues are as follows:

Expansion of Airport Capacity

Policy: BIMSTEC supports the need to upgrade and expand airport infrastructure to meet the growing regional demand for air travel, with its ability to help promote economic development and social progress in the region.

Strategy: BIMSTEC will promote the demand-based development of airport facilities in the Member States by encouraging their prioritization in national plans and in discussions with member governments and international donor agencies.

Development of Freight Services and Facilities

Policy: BIMSTEC recognizes the need for more modern air cargo handling and equipment at the region's main airports to support the growing demand for airfreight movements arising from the region's economic development and the gradual transition towards the production of highervalue exports requiring more rapid transit.

Strategy: BIMSTEC supports the need for investment in cargo infrastructure and equipment at major airports in the Member States and will encourage prioritization of its development wherever possible.

Development of Support Facilities for LCC Operations

Policy: BIMSTEC recognizes the importance of the expansion of LCC operations in the region in providing increased access to international air travel among BIMSTEC Member States, thus helping to stimulate economic development and social progress in the region.

Strategy: BIMSTEC will promote the development of additional infrastructure where needed at the region's main airports to facilitate the handling of LCC services, without compromising the infrastructure needed for servicing legacy carriers.

Trade Facilitation Policies and Strategies

At the time of the BTILS in 2007, the focus on trade facilitation was mainly concentrated on the development of physical infrastructure, particularly the facilities at the border crossings and any supporting inland clearance depots (ICDs). This was compatible with the overall emphasis on "hard" infrastructure at that time. However, it has become increasingly

clear that the practices and procedures at the borders represents a critical nontariff barrier that is equal to or even more of a constraint to the efficient movement of international traffic through those facilities and is a prime cause of border congestion. The two issues of border infrastructure and practices and procedures appear intrinsically linked, because any improvements in the physical infrastructure will often generate only limited benefits unless there are corresponding enhancements in the border operations to ensure more rapid transit times through those new facilities.

Analysis of the current situation suggests the various issues addressed in the BTILS could be amalgamated to provide a significantly smaller number of more focused policies that could be more easily monitored. Regarding "hard" infrastructure, the key issues are further development of the main border posts, including any associated dry ports, and of ICDs. The "soft" infrastructure issues mainly relate to customs modernization and the ever-increasing use of information and communication technology (ICT), as well as the introduction of new approaches to automation and reductions in trade documentation. The recommended policies and strategies designed to address these specific issues are as follows:

Development of Border Infrastructure

Policy: BIMSTEC recognizes the need to develop additional infrastructure at the main land borders in the Member States to facilitate the movement of intra-BIMSTEC trade and to assist in promoting economic development in those border areas.

Strategy: BIMSTEC will encourage the prioritization of the development of border infrastructure at all of the main BIMSTEC land borders, including their inclusion in national development plans and in discussions with the relevant national authorities and international donors.

Construction of ICDs

Policy: BIMSTEC recognizes the need for further development of inland clearance depots to reduce the risk of increased congestion at the main seaports and to facilitate clearances, thus promoting economic development inland beyond the seaboards.

Strategy: BIMSTEC will promote the development of inland clearance depots at appropriate locations in the Member States by encouraging their inclusion in national development plans and in discussions with relevant authorities and donors.

Simplification and Harmonization of Import-Export Documentation

Policy: BIMSTEC recognizes the need for simplification and harmonization of the regional trade facilitation environment in order to promote intra-BIMSTEC trade and the resulting economic development.

Strategy: BIMSTEC will encourage Member States to review and rationalize their documentation requirements in relation to import and export clearances wherever possible and promote the development of more mutual recognition agreements between Member States.

Further Development of Automated Systems

Policy: BIMSTEC recognizes the need for further automation in the trade facilitation environment, including implementation of more automated processing applications and the development of national single windows, in order to promote trade in the BIMSTEC Member States and to realize the economic development that such trade can generate.

Strategy: BIMSTEC will encourage the prioritization of upgrading of the existing ICT systems within national customs and help promote the establishment of national single windows with the relevant national organizations and international donors.

Logistics Policies and Strategies

A key problem has been the differing interpretations of the terminology between the institutional perception of logistics and those of the organizations actually operating within the marketplace. The transport industry considers logistics as being the management of the overall supply chain between the points of production and consumption. Given this industry definition, it is evident that logistics is likely to be dominated by the private sector, as it requires high levels of customer orientation and complex ICT support. Consequently, this subject probably lies beyond BIMSTEC's regional development remit and its influence would likely be minimal.

Conversely, the institutional understanding of "logistics" tends to be synonymous with "transport," in which case it can be argued that most of the policies and strategies described above relate to transport, and therefore directly or indirectly to enhancing logistics. It was considered there was limited value in attempting to develop particular additional policies and strategies, especially as no progress had been identified in the existing BTILS logistics policies and strategies.

Proposed BIMSTEC Priority Infrastructure Projects 2014-2020

BIMSTEC's remit on its formation in June 1997 was to promote free trade within the region, increase cross-border investment and tourism, and promote technical cooperation. In the context of the updating and enhancement of the BTILS, there is a need to not only identify policies and strategies for the transport and logistics sectors commensurate with that remit, but also to identify priority infrastructure projects which could: (i) support the overall aims of BIMSTEC; (ii) operationalize the updated policies and strategies underlying BTILS; and (iii) potentially be used as a mechanism to monitor progress in the implementation of those policies and strategies.

In the Phase I report, a "long list" of infrastructure projects was prepared. This consisted of future projects identified by relevant officials in each Member State, the contents of national sector development plans, and/or the programs and plans of the various international donors. The majority of these projects are expected to be executed during the period 2014-2020, but in many cases their implementation timing will be highly dependent on the availability and scheduling of funding. It was recognized that the initial long list contained few "soft" or nonphysical infrastructure projects. This was because such projects are generally not specified within national plans, or they represent components within ongoing short-term technical assistance initiatives. However, it is appreciated that there will be ongoing demand for various soft infrastructure projects, either in order to support the hard infrastructure programs in the form of planning studies or to assist countries in achieving international best practice in other areas, such as trade facilitation and transport facilitation. Consequently, a number of potential soft infrastructure projects were added to the initial long list for priority assessment purposes.

The study proposed the identification of a "short list" of priority hard and soft infrastructure projects that would support the aims of BIMSTEC, or alternatively that could be used to monitor the implementation of their transport policies and strategies. However, it was also recognized that this "short list" should include consideration of relevant ongoing projects impacting on trade connectivity, particularly those which had just been approved for funding or were at an early stage of implementation. Many of the identified "long list" projects will probably have a significant time lapse between their commencement and completion and it was therefore logical to include a variety of projects that could be realized during the initial part of the policy and strategy period. The inclusion of projects that have already started can demonstrate continuity in enhancing BIMSTEC connectivity and assist in establishing a more effective monitoring mechanism. Thus, all key BIMSTEC-related ongoing transport infrastructure projects were added to the Phase I long list to ensure that all relevant infrastructure activities between 2014 and 2020 were included in the priority assessment.

A standard methodology for identification of priority projects is to screen projects using a series of selected criteria reflecting the key objectives of the particular initiative. Using this approach, each project is individually evaluated and then scored, with higher scores reflecting its positive impact in achieving the goals of that particular criteria—i.e., the higher the number scored, the greater its potential positive effect in relation to that criteria. However, it is also recognized all criteria may not be of equal importance, so it is necessary to have a weighting index that ensures the most important criteria score more highly than the less relevant ones. The resulting criteria score multiplied by the weighting index provides a total score per project, and this can then be used to identify the likely prioritization of initiatives. The advantage of this structured methodology is that it can be adapted for use in each of the transport modes and enables priority comparisons to be undertaken between modes.

A common approach is also to limit the size of both the criteria scoring and the weighting indexes. Lower scores and multipliers are not only simpler to apply, but the application of higher numbers and multipliers tends to artificially exaggerate the differences between projects. Criteria scoring based on a scale of 1–5 and a weighting index multiplier of 1–3 were considered sufficient to highlight those projects that best comply with the range of selected criteria, and therefore represent the priority projects. The criteria and weighting indexes were agreed by delegates at the Phase I workshop.

In prioritizing projects, it should be noted that all of the 166 projects listed in the assessment (Appendix 1) have been identified as being important in a national context, otherwise they would not have been included in governmental or donor infrastructure development programs. In some cases the projects are clearly identified as national priorities, but in others they are included within general planning programs without any specific prioritization relative to each other. A further complication is that many national plans tend to be modal specific, mainly because different ministries or departments are often responsible for the various transport modes. Clearly, this situation makes prioritization within a BIMSTEC multimodal transport remit more complex. The objective of the screening process is to identify, in a structured manner, those projects whose implementation is likely to be the most beneficial to the achievement of BIMSTEC's overall remit within the transport sector—that of enhancing connectivity among the member states, especially to promote trade with its positive impact on regional economic development.

The resulting priority projects above all relate to development of hard infrastructure, but it is recognized that soft infrastructure projects such as prefeasibility, feasibility, and project preparation technical assistance studies linked to potential investment projects also need to be considered. Another common type of soft infrastructure project relates to trade and transport facilitation. Such projects are particularly important to BIMSTEC as they facilitate the movement of trade between the Member States. These consist mainly of regional initiatives, such as through ADB-supported South Asia Subregional Economic Cooperation (SASEC) and Greater Mekong Subregion programs and those developed by Japan International Cooperation Agency (JICA), the World Bank, and World Customs Organization, among others. Another important area is capacity building in support of hard infrastructure development, such as training in transport planning, road engineering, transport economics, and rail management. These types of projects are designed to provide the Member States with increased technical capacities to enable them to identify, plan, design and undertake transport projects without having to rely as heavily on external technical resources.

Using a similar screening approach, the scoring differentials in soft infrastructure projects were not as great as those for hard infrastructure. This was not surprising as the majority of projects related to differing facets of trade or transport facilitation, and thus there was an element of commonality between them. The requirements for initiatives to reduce the levels of trade documentation, build capacity in customs departments, and develop national single windows suggest there may be potential for a regional, rather than solely national, approach. The other highly ranked soft projects related to the planning of developments in Myanmar. The government has initiated these planning projects, with the assistance of JICA, and the results were seen as critical in identifying national hard transport infrastructure projects, and subsequently prioritizing those projects of significance to BIMSTEC. Until these projects are completed and approved by the government, it is difficult for external parties to focus on the hard infrastructure opportunities in Myanmar.

Table 1 Proposed Short List of BIMSTEC Priority Projects, 2014–2020

RoadBAN4 laning Daudkandi-Chittagong highway2014-2015RoadBANConstruction of second Katchpur, Megna, Gomti bridges2014-2018RoadBAN4 laning Benapole to Jessore2016-2020RoadBAN4 laning Jessore to Magura to Daulatdia2016-2020RoadBANConstruction of the Padma bridge2015-2020RoadBAN4 laning Paturia to Nabinagar2016-2020RoadBTNChhukha-Damchu bypass on the Thimphu-Phuentsholing highway2015-2016
RoadBAN4 laning Benapole to Jessore2016–2020RoadBAN4 laning Jessore to Magura to Daulatdia2016–2020RoadBANConstruction of the Padma bridge2015–2020RoadBAN4 laning Paturia to Nabinagar2016–2020
RoadBAN4 laning Jessore to Magura to Daulatdia2016–2020RoadBANConstruction of the Padma bridge2015–2020RoadBAN4 laning Paturia to Nabinagar2016–2020
RoadBANConstruction of the Padma bridge2015–2020RoadBAN4 Ianing Paturia to Nabinagar2016–2020
Road BAN 4 laning Paturia to Nabinagar 2016–2020
ŭ ŭ
Road RTN Chhukha-Damchu hynass on the Thimphu-Phuentsholing highway 2015-2016
Though bits Children Daniella Dypass on the Hillipha-Huelitsholling Highway 2013-2010
Road IND 4 laning Motihari–Raxaul National Highway NH 28A 2014–2015
Road IND 4-laning NH from Dumdum to Barasat 2014–2018
Road IND 4-laning NH from Barasat to junction State Road 1 2014–2018
Road IND 4-laning elevated road to Kolkata Port 2014–2016
Road IND 4-laning access roads to Diamond Harbor 2014–2016
Road IND 4-laning missing highway link near Siliguri NH 31D 2014–2016
Road IND 2-4 laning NH from Imphal to Moreh 2015-2018
Road IND Improvements in highway links in West Bengal and Bihar 2014–2016
Road IND 4 laning Kolkata–Siliguri corridor NH 34 2014–2020
Road IND 4 laning Siliguri–Guwahati NH 31C 2014–2018
Road IND 4 laning Guwahati-Shillong NH 40 2014-2015
Road MYA New border link Mae Sot/Myawaddy 2015–2018
Road MYA Myawaddy-Kawkareik road 2014-2017
Road MYA Construction of Kawkareik–Eindu road 2015–2018
Road MYA Improvement of Thilawa-East Dagon road 2015-2017
Road MYA Yagyi-Kalewa road improvement 2015–2017
Road MYA Bridges on Kalewa–Tamu road 2014–2016
Road NEP Connection road between ICP and the ICD at Birgunj 2016–2017
Road NEP Kathmandu-Terai Fast Track Road 2016–2020
Road NEP Nijgadh-Pathalaiya-Raxaul road upgrade 2016-2019
Road SRI Port Access Expressway project 2016–2019
Road SRI Extension of Colombo-Katunayake Expressway 2015-2018
Road THA 4 laning of the Tak–Mae Sot highway 2014–2018
Road THA New border link Mae Sot/Myawaddy 2015–2018
Road THA Development of the Nong Kham interchange 2014–2018
Rail BAN Tongi-Bhairab Bazaar extra tracking 2014–2015
Rail BAN Second bridges at Bhairab Bazaar and Titas 2014–2016
Rail BAN 2 more lines Dhaka-Tongi and Tongi-Joydevpur 2014-2015
Rail BAN Double tracking Laksham-Akhaura link 2016-2019
Rail BAN Bridge parallel to Bangabandhu Bridge 2016–2020
Rail IND Eastern Dedicated Freight Corridor 2014–2019

continued on next page

Table 1 continued

Mode	Country	Project	Timescale
Rail	NEP	5 new rail connections with India	2014-2020
Rail	THA	Chachoengsao-Klong 19-Kaeng Khoi project	2014-2016
Maritime	BAN	Karnafully Container Terminal at Chittagong	2014-2016
Maritime	IND	New container port at Diamond Harbor	2014-2017
Maritime	IND	Elevated expressway into Chennai Port	2014-2015
Maritime	IND	Additional harbor cranes at Kolkata Port	2014
Maritime	MYA	New port facilities at Thilawa special economic zone	2014-2020
Maritime	SRI	Extension of East Terminal Colombo	2014-2017
Maritime	SRI	Construction of West Terminal Colombo	2018-2020
Maritime	THA	Development of Phase III at Laem Chabang	2017-2024
Maritime	THA	Development of new coastal terminal at Laem Chabang	2015-2016
Maritime	THA	Development of new rail terminal at Laem Chabang	2015-2016
Aviation	BAN	Upgrading of runway at Dhaka Airport	2015-2018
Aviation	BAN	Improvement of parking aprons at Dhaka Airport	2014
Aviation	BTN	Expansion and development of facilities at Paro Airport	2014-2017
Aviation	IND	Further development of Delhi Airport	2014-2018
Aviation	MYA	Upgrading of Yangon Airport	2014-2016
Aviation	NEP	Major development of Kathmandu Airport	2014-2017
Aviation	SRI	Phase II development of Bandaranaike International Airport, Colombo	2015-2017
Aviation	THA	Major development of Suvarnabhumi Airport at Bangkok	2014-2020
TF	BAN	Second rail-connected ICD in Dhaka	2015-2018
TF	BAN	Developments at Benapole and Burimari	2014-2017
TF	BTN	New ICD and access road to Pasakha Industrial Estate	2015-2017
TF	BTN	New dry port at Phuentsholing + northern bypass	2014-2018
TF	IND	ICP at Petrapole	2014-2015
TF	MYA	Yangon/East Dagon ICD project	2014-2016
TF	NEP	ICP at Birgunj	2014-15

BAN = Bangladesh, BTN = Bhutan, ICD = inland container depot, ICP = integrated check post, IND = India, MYA = Myanmar, NEP = Nepal, NH = National Highway, SRI = Sri Lanka, TF = trade facilitation, THA = Thailand.

The assessment indicated the priority BIMSTEC soft infrastructure projects related to the following issues:

- increased customs automation through system upgrades;
- reductions in trade documentation;
- training of border personnel;
- development of national single windows;
- transport planning in Myanmar and
- port and road planning in Bangladesh.

It can be seen that in relation to BIMSTEC soft infrastructure, the priorities should probably be issue-based, rather than concentrated on particular projects. This reflects the degree of commonality of issues in many of the countries and the particular problem of identifying soft infrastructure projects on a national basis that are beneficial to BIMSTEC with its regional remit.

Implementation Indicators

A key issue identified earlier was the absence of an indicator mechanism in the earlier BTILS. While it is recognized that BIMSTEC may not have had the institutional capacity to monitor progress at that time, there was also no suitable mechanism put in place to measure progress in implementation. Given this caveat it was proposed to not only have fewer, more focused policies and strategies, but to link them wherever possible to specific projects, which when implemented could demonstrate whether that particular policy or strategy was progressing. BIMSTEC is expected to continue to have limited specialist resources available to monitor implementation and consequently there was a need to devise a simple monitoring mechanism capable of measuring progress by means of the undertaking and completion of the identified priority projects. The indicators for each of the policies and strategies are shown in Tables 2-7.

Table 2 Roads: Policy and Strategy Linkages of Priority Projects

Issue	Policy	Strategy	Project
Upgrading of Border Roads	Border roads between BIMSTEC Member States should be upgr aded consistent with the existing and projected future volumes of traffic expected to use that border connection, thus helping to promote increased intra-BIMSTEC trade.	BIMSTEC will encourage Member States to include projects to upgrade the access roads to the main BIMSTEC border crossings within their national road development plans and their prioritization, as well as promote such investments in relevant development forums.	4 laning Benapole to Jessore (BAN) Upgrading Imphal-Moreh highway (IND) 4 laning Motihari-Raxaul NH 28A (IND) Myawaddy-Kawkareik road (MYA) Kawkareik-Eindu road (MYA) Kalewa-Tamu road (MYA) Bridges on Kalewa-Tamu road (MYA) Connection of ICP at Birgunj(NEP) Nijgadh-Pathalaiya-Raxaul road (NEP) Upgrading of Tak-Mae Sot highway (THA)
Upgrading Port Access Roads	Road connectivity at the main BIMSTEC ports should be enhanced between the port gate and the connecting road networks to eliminate congestion on port access roads, thus helping to reduce transaction costs associated with trade, including intra-BIMSTEC traffic.	BIMSTEC will encourage Member States to include the upgrading or construction of dedicated port access roads in their national road development plans in situations where there is congestion on the existing access roads or where new ports are being developed.	Elevated accessway to Kolkata Port (IND) Access roads to Diamond Harbor (IND) Elevated access road to Chennai Port (IND) Upgrade Thilawa-East Dagon road (MYA) Port access expressway project (SRI) Extension of Colombo-Katunayake Expressway (SRI) Nong Kham Interchange (THA)

continued on next page

Table 2 continued

lssue	Policy	Strategy	Project
Enhancement of Arterial Links to Borders and Ports	Road linkages between the BIMSTEC concentrations of trade supply and demand and the land and sea borders should be accorded high priority in national road transport plans, thus expediting intra-BIMSTEC trade movements and reducing transaction costs and potential trade corridors.	BIMSTEC will encourage Member States to prioritize road developments along the key national arterial routes that represent the region's main existing and potential trade corridors.	Daukandi-Chittagong highway (BAN) Second Katchpur, Megna, Gomti bridges (BAN) Construction of Padma bridge (BAN) 4-laning Jessore-Magura-Daulatdia (BAN) 4 laning Paturia-Nabinagar (BAN) Chhukha-Damchu bypass on Thimphu-Phuentsholing highway (BTN) Missing link near Siliguri NH 31D (IND) 4 laning Dumdum-Barasat (IND) 4-laning Barasat to junction State Road 1 (IND) 4 laning Kolkata-Siliguri NH 34 (IND) 4 laning Siliguri-Guwahati NH 31C (IND) Improvements in West Bengal and Bihar (IND) 4 laning Guwahati-Shillong NH 40 (IND) Yagyi-Kalewa road (MYA) Kathmandu-Terai Fast Track Road (NEP)
Coordination of Road Programs	For BIMSTEC to become more physically integrated it is important that Member States coordinate their road planning to enhance the region's connectivity as part of their national planning mechanisms, thus supporting joint efforts to develop complementary road planning.	BIMSTEC will encourage Member States to exchange information on their national road development programs and establish a mechanism for the effective exchange of relevant road planning data to facilitate future coordination of road investments.	Development of the Trilateral Highway both within Myanmar and connection in India and Thailand (IND/MYA/THA) New border link Mae Sot/Myawaddy (MYA and THA)

 Table 3
 Road Transport: Policy and Strategy Linkages of Priority Projects

Issue	Policy	Strategy	Project
Implement Through	BIMSTEC recognizes the need to develop through-transport	BIMSTEC will encourage Member States to develop transport access	Monitoring of cross-border transport agreement re:
Transport Agreements	agreements between BIMSTEC Member States and their neighbors in order to reduce transport costs	agreements with their neighbors wherever possible, based on either limited or unlimited access, and	arrangements between Myanmar and Thailand Monitoring of bilateral
	and facilitate and promote intra- regional trade to the overall benefit of member states.	will support subregional initiatives designed to encourage such throughtransport arrangements.	discussions between Bangladesh and India

Table 4 Rail: Policy and Strategy Linkages of Priority Projects

Issue	Policy	Strategy	Project
Rail Connectivity to Landlocked Countries	BIMSTEC recognizes the specific connectivity needs of the landlocked Member States and supports their need for modal alternatives where viable in order to promote intra-BIMSTEC trade and social development along the borders of the respective countries.	BIMSTEC will encourage the development of rail links between India and the landlocked Member States of Bhutan and Nepal.	5 new rail connections between India and Nepal (NEP)
Enhanced Rail Connectivity between Ports and Their Hinterland	BIMSTEC Member States require enhanced rail accessibility to their main ports to support the growth in intra-regional trade and to encourage economic and social development at inland locations.	BIMSTEC will encourage Member States to prioritize rail access to new and existing ports, especially for the movement of bulk and semi-bulk cargoes and the movement of container traffic between the ports and inland ICDs.	Tongi-Bhairab Bazaar extra tracking (BAN) Second bridges at Bhairab Bazaar and Titas (BAN) Two extra lines Dhaka-Tongi and Joydevpur (BAN) Double tracking Laksham-Akhaura (BAN) Bridge parallel to Bangabandhu Bridge (BAN) Eastern Dedicated Freight Corridor (IND) Chachoengsao-Klong 19-Kaeng Khoi project (THA)

Table 5 Maritime: Policy and Strategy Linkages of Priority Projects

lssue	Policy	Strategy	Project
Development of Deeper Water Ports	BIMSTEC recognizes the need for deeper water ports in the north of the Bay of Bengal and Andaman Sea to accommodate larger container feeder vessels in order to facilitate trade and promote economic development in the vicinity of port complexes.	BIMSTEC will actively promote the development of new ports in the Member States and expansion of existing harbor infrastructure designed to increase the capacity of the region's ports to handle the anticipated growth in container traffic.	Karnafully Container Terminal in Chittagong (BAN) New container port at Diamond Harbor (IND) Construction of East Terminal at Colombo (SRI) Construction of West Terminal at Colombo (SRI) Phase III at Laem Chabang (THA) Coastal terminal at Laem Chabang (THA) Rail terminal at Laem Chabang (THA)
Container Handling in the Bay of Bengal	BIMSTEC recognizes the importance of container shipping to the Member States and the need for ports to continue investing in modern container handling equipment to ensure raising terminal performance to help support the enabling environment for rapid economic development.	BIMSTEC will encourage the port sector to invest in additional container handling equipment, commensurate with demand and the need to raise handling performance to be compatible with world "best practice" standards.	Additional harbor cranes at Kolkata (IND) New port facilities at Thilawa (MYA)

Table 6 Aviation: Policy and Strategy Linkages of Priority Projects

lssue	Policy	Strategy	Project
Expansion of Airport Capacity	BIMSTEC supports the need to upgrade and expand airport infrastructure in the Member States to meet the growing regional demand for air travel, with its ability to help promote economic development and social progress in the region.	BIMSTEC will promote the demand-based development of airport facilities in the Member States by encouraging their prioritization in national plans and in discussions with member governments and international donor agencies.	Upgrading of runway at Dhaka Airport (BAN) Development of facilities at Paro (BTN) Upgrading of Yangon Airport (MYA) Major development of Kathmandu Airport (NEP) Phase II development of Bandaranaike International Airport at Colombo (SRI) Major development of Suvarnabhumi Airport (THA)
Development of Freight Services and Facilities	BIMSTEC recognizes the need for more modern air cargo handling and equipment at the region's main airports to support the growing demand for airfreight movements arising from the region's economic development and the gradual transition toward the production of higher-value exports requiring more rapid transit.	BIMSTEC supports the need for investment in cargo infrastructure and equipment at major airports in the Member States and will encourage its development prioritization wherever possible.	Expansion and development of facilities at Paro (BTN) Further development of Delhi Airport (IND)
Development of Support Facilities for Low-Cost Carrier (LCC) Operations	BIMSTEC recognizes the importance of the expansion of LCC operations in the region in providing increased access to international air travel between BIMSTEC Member States, thus helping to stimulate economic development and social progress in the region.	BIMSTEC will promote the development of infrastructure at the region's main airports in a manner that facilitates LCC services, without compromising the infrastructure needed for servicing legacy carriers.	Improved parking aprons at Dhaka (BAN)

 Table 7
 Trade Facilitation: Policy and Strategy Linkages of Priority Projects

Issue	Policy	Strategy	Project
Development of Border Infrastructure	BIMSTEC recognizes the need to develop additional infrastructure at the main land borders in the Member States to facilitate the movement of intra-BIMSTEC trade and to assist in promoting economic development in those border areas.	BIMSTEC will encourage the prioritization of the development of border infrastructure at all of the main BIMSTEC land borders, including their inclusion in national development plans and in discussions with the relevant national authorities and international donors.	Developments at Benapole and Burimari (BAN) New ICP at Petrapole (IND) New Mae Sot/Myawaddy border (THA and MYA) New ICP at Birgunj (NEP)

continued on next page

Table 7 continued

Issue	Policy	Strategy	Project
Construction of Inland Container Depots (ICDs)	BIMSTEC recognizes the need for further development of ICDs in order to reduce the risk of increased congestion at the main seaports and to facilitate clearances, thus promoting economic development of inland seaboards.	BIMSTEC will promote the development of ICDs at appropriate locations in the Member States by encouraging their inclusion in national development plans and in discussions with relevant authorities and donors.	Second rail-connected ICD in Dhaka (BAN) New dry port at Phuentsholing + northern bypass (BTN) ICD at Pasakha Industrial Estate + access road (BTN) Yangon/East Dagon ICD project (MYA)
Simplification and Harmonization of Import-Export Documentation	BIMSTEC recognizes the need for simplification and harmonization of the regional trade facilitation environment in order to promote intra-BIMSTEC trade and consequent economic development.	BIMSTEC will encourage Member States to review and rationalize their documentation requirements in relation to import and export clearances wherever possible and promote the development of more mutual recognition agreements between Member States.	Possible SASEC project business process analysis extension
Further Development of Automated systems	BIMSTEC recognizes the need to further automation in the trade facilitation environment, including implementation of more processing applications and the development of national single windows, in order to promote trade in the BIMSTEC Member States and to realize the economic development that such trade can generate.	BIMSTEC will encourage the prioritization of upgrading of existing IT systems within national customs operations and help promote the establishment of national single windows with the relevant national organizations and international donors.	Customs IT upgrades in Bangladesh, Bhutan, Myanmar, and Nepal Development of national single windows in all countries except Thailand

BAN = Bangladesh, BTN = Bhutan, CBTA = cross-border transport agreement, ICD = inland container depot, ICP = integrated check post, IND = India, IT = information technology, LCC = low-cost carrier, MYA = Myanmar, NEP = Nepal, SASEC = South Asia Subregional Economic Cooperation, SRI = Sri Lanka, THA = Thailand.

BIMSTEC Transport Infrastructure and Logistics Action Plan 2014-2020

The objective of the BIMSTEC Transport Infrastructure and Logistics Action Plan 2014-2020 is to provide a "road map" to enhanced regional transport development based on improved connectivity, particularly to support growth in intra-regional trade. Firstly, it is designed to highlight the key BIMSTEC program developments and their respective scheduling, tracking progress in the implementation of regional transport infrastructure and logistics projects. Secondly, it can act as a simple monitoring mechanism, so that the BIMSTEC Secretariat and/or its technical support resources can easily measure the implementation for the agreed policies and strategies on a regular basis.

It is recognized BIMSTEC is neither a funding nor implementation agency and therefore its influence over the execution of the overall plan may be limited. Nonetheless, as a regional "pressure group" with increasing influence, BIMSTEC may be able to persuade Member States to prioritize projects which have been delayed and/or to promote the early implementation or completion of others. In order to be able to exert influence in the transport sector, it is important that BIMSTEC has an established plan and is able to collect relevant data to identify progress in the implementation of that plan.

The BIMSTEC Transport Infrastructure and Logistics Action Plan 2014–2020 shown below comprises of a list of these policy and strategy indicators, together with their projected implementation timescales. This will allow the BIMSTEC Secretariat to use the plan to highlight the undertaking and completion of various projects to be able to demonstrate and publicize policy progress. The majority of these projects are scheduled for completion between 2014 and 2018, including some short-term projects capable of demonstrating the achievement of some early goals. However, it is realized with projects of this complexity and cost that some "slippage" is almost inevitable, thus the emphasis on projects expected to be completed within the plan's time frame even allowing for such slippage.

It is important to appreciate that the plan should remain a "live" document. As projects are completed, they should be replaced with other relevant projects, probably from the long list, though it is recognized that during the plan's implementation period, new projects and emphasis may arise. The plan should be seen as a rolling implementation program, thus the need for regular monitoring of projects within the plan.

The difficulties in implementing the BIMSTEC Transport Infrastructure and Logistics Plan 2014-2020 should not be underestimated. The cost of implementing the long list of BIMSTEC projects is estimated at \$45 billion-\$50 billion, of which only approximately \$18 billion, or less than 40%, has been identified as having indicative funding sources. The implementation cost of the new projects on the plan's short list of priority projects is estimated to be about \$15 billion, of which approximately \$8 billion, or just over 50%, has provisional allocated funding from government, donor, or private sources. Consequently, the risk of implementation delays due to funding shortfalls is still significant. In addition, some of the ongoing projects are being undertaken in stages and indications are that sufficient funding to complete all of the phases may not have been allocated at this stage.

BIMSTEC Transport Infrastructure and Logistics Action Plan 2014-2020 Table 8




Table 8 continued

Issue	Indicator Project	2014	2015	2016	2017	2018	2019	2020
	4 Ianing Paturia–Nabinagar (BAN)							
	Chhukha-Damchu bypass on Thimphu-Phuentsholing highway (BTN)							
	Missing link near Siliguri NH 31D (IND)							
	4 laning Dumdum-Barasat (IND)							
	4 laning Barasat to junction State Road 1 (IND)							
	4 Ianing Kolkata-Siliguri NH 34 (IND)							
	4 Ianing Siliguri-Guwahati NH 31C (IND)							
	Improvements in West Bengal and Bihar (IND)							
	4 laning Guwahati-Shillong NH 40 (IND)							
	Upgrading of Yagyi-Kalewa road (MYA)							
	Kathmandu-Terai Fast Track Road (NEP)							
Coordination of Road Programs	ad Programs							
	Development of the Trilateral Highway (IND/MYA/THA)							
	New border link Mae Sot/Myawaddy (MYA and THA)							
Lack of Through Transport	ansport							
	Monitoring of cross-border transport agreement, Myanmar and Thailand							
	Monitoring bilateral discussions, Bangladesh and India							
Rail Connectivity to	Rail Connectivity to Landlocked Countries							
	5 new rail connections between India and Nepal (NEP)							
Enhanced Rail Conr	Enhanced Rail Connectivity between Ports and Their Hinterland							
	Tongi-Bhairab Bazaar extra tracking (BAN)							
	Second bridges at Bhairab Bazaar and Titas (BAN)							
	2 more lines Dhaka-Tongi and Joydevpur (BAN)							
							continue	continued on next page

Table 8 continued

Issue	Indicator Project	2014	2015	2016	2017	2018	2019	2020
	Double tracking Laksham-Akhaura (BAN)							
	Bridge parallel to Bangabandhu Bridge							
	Eastern Dedicated Freight Corridor (IND)							
	Chachoengsao-Klong 19-Kaeng Khoi project (THA)							
Development of I	Development of Deeper Water Ports							
	Karnafully Container Terminal in Chittagong (BAN)							
	New container port at Diamond Harbor (IND)							
	Construction of East Terminal at Colombo (SRI)							
	Construction of West Terminal at Colombo (SRI)							
	Development of Phase III at Laem Chabang (THA)							
	Development of new coastal terminal (THA)							
	New rail terminal at Laem Chabang (THA)							
Container Handli	Container Handling in the Bay of Bengal							
	Additional harbor cranes at Kolkata (IND)							
	New port facilities at Thilawa (MYA)							
Expansion of Airport Capacity	oort Capacity							
	Upgrading of runway at Dhaka Airport (BAN)							
	Development of facilities at Paro (BTN)							
	Upgrading of Yangon Airport (MYA)							
	Major development of Kathmandu Airport (NEP)							
	Phase II development of Bandaranaike International Airport at Colombo (SRI)							
	Development of Suvamabhumi Airport (THA)							
							continuec	continued on next page

Table 8 continued

Issue	Indicator Project	2014	2015	2016	2017	2018	2019	2020
Development of Freight Services and Facilities	s and Facilities							
Developmen	Development of freight facilities at Paro (BTN)							
Further deve	Further development of Delhi Airport (IND)							
Development of Support Facilitie	Development of Support Facilities for Low-Cost Carrier Operations							
Improved pa	Improved parking aprons at Dhaka (BAN)							
Development of Border Infrastructure	ucture							
Developmen	Developments at Benapole and Burimari (BAN)							
New ICP at F	New ICP at Petrapole (IND)							
New border	New border link Mae Sot/Myawaddy (MYA and THA)							
New ICP at E	New ICP at Birgunj (NEP)							
Construction of Inland Container Depots (ICDs)	er Depots (ICDs)							
Second rail-c	Second rail-connected ICD in Dhaka (BAN)							
ICD at Pasak	ICD at Pasaka Industrial Estate + access road (BTN)							
New dry por	New dry port in Phuentsholing + bypass (BTN)							
Yangon/East	Yangon/East Dagon ICD project (MYA)							
Simplification and Harmonizatio	Simplification and Harmonization of Import-Export Documentation							
Possible SAS	Possible SASEC project business process analysis extension							
Further Development of Automated Systems	ated Systems							
Customs IT o Nepal	Customs IT upgrades in Bangladesh, Bhutan, Myanmar, and Nepal							
Development of except Thailand	Development of national single windows in all countries except Thailand							

BAN = Bangladesh, BTN = Bhutan, ICD = inland container depot, ICP = integrated check post, IND = India, IT = information technology, MYA = Myanmar, NEP = Nepal, SASEC = South Asia Subregional Economic Cooperation, SRI = Sri Lanka, THA = Thailand.

Monitoring Framework

The development an effective monitoring framework capable of measuring progress in the implementation of the study recommendations will become critically important once those recommendations have been endorsed by BIMSTEC. As indicated, one of the caveats highlighted in the assessment of the current policies and strategies was the absence of a monitoring arrangement under the BTILS and the consequent lack of knowledge within BIMSTEC as to how both these and the action plan were progressing. The proposal is to rectify this situation by developing a simple monitoring framework to track implementation of both the updated policies and strategies and the new action plan.

The proposed framework is based on utilizing the projects as indicators for each of the policies and strategies as shown in the action plan above. This approach means that by monitoring the progress of the individual projects within the plan, it is also possible to measure implementation of the agreed policies and strategies. This duality simplifies the monitoring processes and limits the amount of data necessary to identify progress in both areas.

The monitoring would be based on tracking the progress of each of the projects and programs within the action plan. The initial activity would be to contact relevant project owners and stakeholders to obtain basic project information in order to compile an implementation status checklist. The purposes of this step are primarily to (i) determine the present phase of implementation: namely, planning, project preparation, securing financing procurement and construction; (ii) identify the specific remaining subphases of work to be accomplished; and (iii) to determine an appropriate time frame and duration for each of the remaining subphases of work. Essentially, this provides a more detailed analysis of the 2014-2020 action plan by breaking the various projects down into their individual development components.

The second phase would be to develop an individual time-based implementation spreadsheet for each indicator project covering the remaining subphases of work to be accomplished. A standard format for this spreadsheet could be developed for all Member States to follow, in order to standardize reporting throughout BIMSTEC, irrespective of the country or type of project. A sample of such an Excel-based spreadsheet is shown in Appendix 2. This spreadsheet should be a "live" document designed to be updated by respective project owners on a six monthly basis. Ideally, the project milestones should also be identified in order to have a greater understanding of progress being achieved. One option could be to incorporate this into the BIMSTEC website, thus enabling BIMSTEC to publically demonstrate its ability to implement its policies, strategies, and plans.

The monitoring mechanism will need to be agreed by the appropriate body within BIMSTEC, as well as identification of the parties responsible for its application. It should be noted that tracking progress in over 60 projects spread over seven Member States will require both coordination and resources to be effective. The monitoring would be in two stages—firstly the establishment of the system, and secondly the collation of information to operationalize the monitoring process.

Institutional Framework for BTILS Implementation

In this report, the "institutional framework" relates to the level of sector committees representing the priority sectors, and more specifically the Transport and Communication Sectoral Committee chaired by India as the lead country, plus any proposed expert working groups. The BTILS indicated that once the proposed policy framework and strategies were endorsed by the BIMSTEC policy bodies, the sector committee would decide on the activities and details of investment projects. It was further proposed that the BIMSTEC Transport and Communications Sectoral Committee be divided into two separate committees, one covering communications and the other transport and logistics. This proposal recognized both the importance of each sector and that there now remained limited synergy between the two subjects.

At the time it was understood that due to the different transport modes and the need for technical advice, there should be some form of technical coordination body between the lead country and the expert groups representing each transport sector. This body was required to coordinate projects and activities under the BIMSTEC transport cooperation agenda, including the action plan and implementation program. It also proposed the establishment of five experts groups representing the transport spectrum that had been addressed by the BTILS study. These groups were to be as follows:

- road development;
- railways;
- maritime transport;
- aviation; and
- transport facilitation and logistics.

Unfortunately, most of these expert groups were never formed, nor the coordinating body. The only meeting to date has been of the road expert group at the inception workshop for this study in Yangon, Myanmar in May 2013, and this was arranged by ADB as part of that forum. The inability to establish the expert groups until 2013 could have resulted from the significant lapse time between their proposed formation and the circulation of their terms of reference in 2007 and the final endorsement of the BTILS 2 years later. It may also potentially reflect a possible lack of motivation to form such an institutional framework during a period when BIMSTEC itself has had difficulties in asserting itself as a key economic cooperation initiative in the region, particularly in the absence of a permanent secretariat. Thirdly, there may have been an underlying perception that such a structure might duplicate institutional framework committees established under the ADB Greater Mekong Subregion and SASEC initiatives or institutions such as the Association of Southeast Asian Nations (ASEAN), and/or the South Asian Association for Regional Cooperation (SAARC).

The overall conclusion was that the proposed structure of individual sector expert working groups reporting to a BIMSTEC sector committee on transport and logistics, assuming such a sector committee was ever formed, is unlikely to be sustainable. The road sector and trade facilitation appeared to be the only areas where the appropriate level of common interest and need for cooperation might have been sufficient to generate interest and active participation, although even this may be questionable due to the potential overlap with other subregional initiatives' existing sector bodies covering these subjects. This suggested a need to rethink the overall concept of establishing sector expert working groups.

When considering a new institutional framework, it was important to also consider the mandated role of the lead country, which under the BIMSTEC priority sector arrangements is responsible for identifying specific projects for facilitation cooperation and to function in consultation with any expert group drawn from Member States. The lead country was also required to chair and coordinate the work of the expert group and to perform the secretariat functions of that expert group, in such a way as to ensure satisfactory and successful implementation of the projects and to monitor the progress of the work. The members of the expert group were expected to be in regular contact through correspondence, including by fax and email, and would meet whenever deemed necessary.

Another factor to consider is the recent establishment of the BIMSTEC Secretariat. Theoretically, the secretariat should be responsible for overall coordination of all BIMSTEC activities, including those in the transport sector. At this stage the institutional relationship between the BIMSTEC Secretariat and the lead country of the various sector committees has yet to be clarified.

Given the problems in establishing the transport sector expert working groups, the lack of internal resources within BIMSTEC, and that the Transport Infrastructure and Logistics Action Plan 2014-2020 addresses a range of transport modes, an alternative institutional framework has been proposed. Firstly, it is suggested that instead of a number of different transport sector expert working groups, BIMSTEC should rely on the formation of a single combined BIMSTEC transport connectivity working group consisting of nominated national experts. Instead of forming expert groups for each transport sector, this working group would, in effect, be the "expert group," with the composition varying according to the particular subject being addressed, with a general meeting once annually, plus working meetings as required.

Consistent with its existing mandate, the lead country, in consultation with the BIMSTEC Secretariat, would convene the working group, and coordinate its work until such time that a decision is made by the relevant BIMSTEC body responsible for the coordination and reporting mechanisms for the working group. ADB may also be requested to provide technical assistance as required.

At any meeting, the composition of the working group should be based specifically on the nature of the particular subject(s) to be discussed, with the membership of the delegations being coordinated by the focal points to be identified by Member States and nominated to the lead country. This flexible arrangement means that all transport modes and trade facilitation can be addressed through a single identified BIMSTEC entity and the relevant national expertise can be assembled as appropriate. This approach also ensures that when ministry officials are requested to attend such meetings, there are relevant issues to be discussed and decisions made. The host country will chair the meeting with the lead country co-chairing (in cases where the host country is not the lead country). Until such time that a decision is made on the reporting mechanism for the working group, the lead

country, in consultation with the BIMSTEC Secretary General, will report the outcomes of the work of the working group to the appropriate BIMSTEC bodies.

Potential BTILS Development Theme

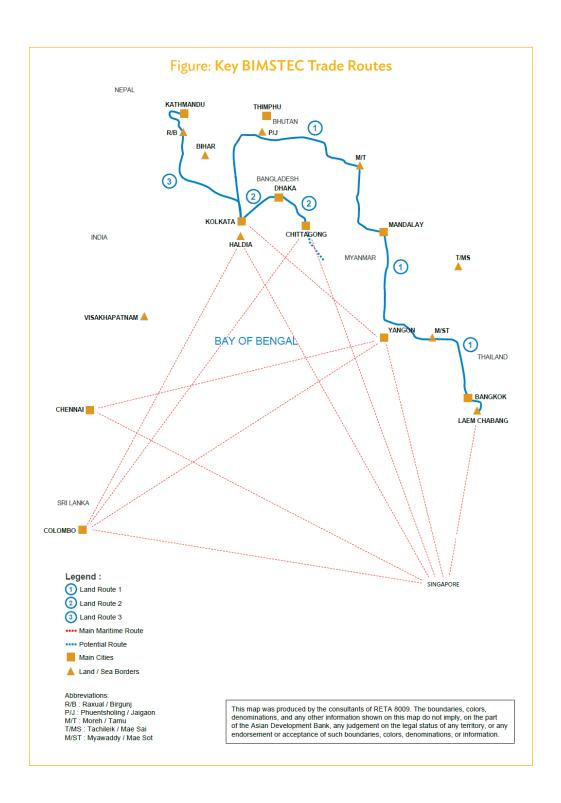
As indicated earlier, BIMSTEC's role in promoting regional development in the transport sector has been limited to date and therefore there is a need to consider new approaches designed to raise its profile, in this case within the international transport sector. One option is to develop a promotional "theme" or "vision" which could be used to raise regional awareness of BIMSTEC as a development entity and more specifically its role in developing the transport sector. In regional development forums, this theme can be developed using a top-down approach, but more often using a bottom-up approach based on the activities it undertakes or plans to adopt. In the case of the BIMSTEC transport sector, this theme identification process can be undertaken by examining the range of priority projects to identify elements of commonality that link them together and which would be compatible with the proposed policies and strategies.

In the context of surface transport, there are three dominant existing or potential BIMSTEC trade routes (see figure):

- Route 1: Kolkata-Siliguri-Guwahati-Imphal-Moreh/Tamu-Mandalay-Bago-Myawaddy/Mae Sot-Tak-Bangkok-Laem Chabang;
- Route 2: Kolkata-Petrapole/Benapole-Jessore-Dhaka-Chittagong; and
- Route 3: Kolkata-Raxaul/Birgunj-Kathmandu.

In the case of Route 1, the volume of international traffic varies considerably along the different sections, with the dominant flows being at the eastern and western ends. In the original BTILS there was some discussion on potential development of BIMSTEC corridors, partly based on the earlier SAARC corridor concept. The major constraint with either transport or economic corridors is that it often tends to suggest the various sections of the corridor are equally important and that traffic travels from one end of the corridor to the other. This is not the case in relation to this trade route, where some sections are critical high-volume sections, whereas others have very low movements of trade. The concept of the project prioritization earlier enforces the view that some sections are more important than others. Traders understandably want priority investment on the transport linkages carrying the most trade, rather than the route as a whole. This particular trade route links South and Southeast Asia, even if the central section consisting of the strategically important Trilateral Highway that forms the "bridgehead" remains only partly developed at this stage. If the ancillary spur connections into Bangladesh, Bhutan, and Nepal are included, of the 29 priority road developments, 14, or almost 50%, are projects either on or linked to this key trade route.

The second trade route is between Kolkata and Chittagong and consists of two main components on either side of Dhaka, both of which are handling large volumes of international and domestic trade. Unlike the first trade route, this link is busy along almost its entire length. There is as yet no connection at the eastern end into Myanmar, though



there have been bilateral discussions on establishing such a link. If this were realized this would be a second route connection between South and Southeast Asia. This southern route includes 11 priority road and rail sections.

The third trade route is between Kolkata and Nepal. However, one of the issues is that road transporters tend to use three different routings on the Indian side, though the main one is via Patna. Another issue is that while this is one of the busiest border crossings in the BIMSTEC region in terms of tonnage throughput, this is predominantly bilateral trade with a wide range of origins or destinations on the Indian side. Nepal's third-country traffic uses the Kolkata-Raxaul road and rail links, but the bilateral traffic only tends to become more concentrated north of Patna and closer to Raxaul. There are six priority projects on this route.

The situation with the ports differs as there are hub ports, such as Colombo; major ports with a mix of mother ships and feeder ships, such as Chennai and Laem Chabang; and yet other ports serviced only by feeder ships, such as Bangkok, Chittagong, Kolkata, and Yangon. In this last case, the connectivity between South and Southeast Asia tends to be mainly indirect via the hub ports, which in addition to Colombo include Port Klang, Singapore and Tanjung Pelepas. There are direct or indirect sea routes between all the main BIMSTEC ports, thus helping to promote intra-BIMSTEC trade. In the case of aviation, almost all the main BIMSTEC airports are linked with each other by direct airline services with legacy carriers or LCCs or both.

Assessment of the projects suggested that connectivity appeared to be the core common theme and this aligns with the policies and strategies which predominantly promote enhanced transport connectivity and intra-regional trade linkages. BIMSTEC is seen as the only regional development forum which specifically links South and Southeast Asia by virtue of its country membership. While it has been suggested BIMSTEC could be the organization that links South and Southeast Asia, in transport terms this wording suggests a dominant east-west orientation, as promoted by India's Look East and Thailand's Look West policies. However, this approach tends to devalue the importance of the northsouth orientation of linkages to and from the landlocked countries and for Sri Lanka. The importance of both orientations and the need for promoting intra-regional linkages between all of the BIMSTEC members suggests "Promoting transport connectivity among BIMSTEC Member States" would be a more embracive development theme.

Bimstec Phase I Long List of Transport Infrastructure Projects and Other Relevant Ongoing Projects

The following is the "long list" of transport infrastructure projects contained in the *Updating* and *Enhancement of the BIMSTEC Transport and Infrastructure and Logistics Study Phase I Report* agreed by the Phase I workshop held at Mae Sot, Thailand, in March 2014 and the additional ongoing projects included in the priority project screening process in the Phase II report.

Road Projects

No	Country	Road Link	No	Country	Road Link	No	Country	Road Link
1	BAN	4 laning Benapole to Jessore	25	IND	4-laning national highway (NH) from Dumdum to Barasat	49	NEP	Kathmandu-Hetauda tunnel road
2	BAN	4 laning Jessore to Magura to Daulatdia	26	IND	4-laning NH from Barasat to junction State Road 1	50	NEP	Kathmandu–Terai Fast Track Road
3	BAN	Construction of the Padma bridge	27	IND	4-laning new bypass road Barasat to Bongaon	51	NEP	Nijgadh-Pathalaiya- Raxaul road upgrade
4	BAN	4 laning of the Paturia to Nabinagar section	28	IND	4-laning highway link near Siliguri NH 31D	52	NEP	Connection road between ICP/ICD
5	BAN	4 laning Akhura to Dharkhar	29	IND	2–4 laning NH from Imphal to Moreh	53	NEP	Widening of Birgunj bypass road
6	BAN	4 laning Dharkhar to Mainamati	30	IND	Improvements in highway links in West Bengal and Bihar	54	NEP	Dharan-Biratnagar (Nepal) road expansion
7	BAN	4 Ianing Dharkhar to Sarail	31	IND	4 laning Kolkata- Siliguri corridor NH34	55	NEP	Belhiya (Nepal)/ Sunauli (India) upgrade
8	BAN	4 laning Tamabil to Sylhet	32	IND	4 laning Motihari– Raxaul NH 28A	56	NEP	Mungling-Narayanghat upgrade
9	BAN	4 laning Sylhet to Sarail	33	IND	Upgrading Panitanki- Fulbari link	57	NEP	Upgrading Mahendra Rajmarga east-west road
10	BAN	4 laning Sarail to Katchpur	34	IND	Upgrading of Jaigaon- Changrabanda route	58	NEP	Construction of Makakali Bridge

continued on next page

Table continued

No	Country	Road Link	No	Country	Road Link	No	Country	Road Link
11	BAN	Chittagong–Gundum (Bangladesh)– Taungbro–Bawlibazar– Kuyaktaw (Myanmar) road ¹	35	IND	4 laning Siliguri- Guwahati NH 31C	59	NEP	Upgrading of Banepa– Bardibas Highway
12	BAN	4 laning Panchagahar to Ranpur (NH-5)	36	IND	4 laning Guwahati- Shillong NH 40	60	NEP	Kathmandu Valley Road Improvement Project
13	BAN	4 laning Burimari to Lalmonirhat to Ranpur	37	IND	Upgrading Shillong – Dawki NH 40	61	SRI	Extension of Colombo- Katunaya Expressway
14	BAN	4 laning Ranpur to Hatikamrul (NH-5)	38	IND	Upgrading Guwahati- Imphal road	62	SRI	Elevated port expressway project
15	BAN	Construction Dhaka- Chittagong Expressway	39	MYA	Construction of Bago NR 1 bypass road	63	SRI	Phase III of the Outer Circular Highway
16	BAN	4 laning Jhenaidah- Jessore-Khulna- Mongla highway	40	MYA	Improvements to Eindu-Thaton road	64	SRI	Colombo elevated expressway programs
17	BAN	4 laning Daudkandi- Chittagong highway	41	MYA	Upgrading of the Thaton-Payagyi road	65	SRI	Northern Highway phases 1–4
18	BAN	Second Katchpur, Megna, Gomti bridges	42	MYA	New border link Mae Sot/Myawaddy	66	SRI	Stage 4 of Southern Expressway
19	BTN	2-laning Samrang- Jomotsangkha road	43	MYA	Improvement of Thilawa–East Dagon road	67	THA	4 laning of the Tak– Mae Sot highway
20	BTN	2-laning northern bypass in nghuentsholing	44	MYA	NH2 between East Dagon and NH 1	68	THA	Mae Sot/Myawaddy border crossing
21	BTN	Chhukha-Damchu bypass on Thimphu- Phuentsholing Highway	45	MYA	Yagyi–Kalewa road improvement project	69	THA	Bangkok- Kanchanaburi motorway
22	BTN	2-laning northern East– West and North–South highways	46	MYA	New bridges on the Kalewa–Tamu road	70	THA	Kanchanaburi/Ban Phu Nam Ron link
23	IND	Elevated road to Kolkata Port	47	MYA	Construction of Myawaddy–Kawkareik road	71	THA	Nong Kham Interchange
24	IND	4-laning access roads to Diamond Harbor	48	MYA	Construction of Kawkareik-Eindu road			

Railway Projects

No	Country	Rail Link	No	Country	Rail Link	No	Country	Rail Link
1	BAN	Rail link from Bhanga to Mawa	13	BAN	Tongi–Bhairab Bazaar extra tracking	24	MYA	Upgrade of Yangon- Mandalay main line
2	BAN	Rail link from Mawa to Dhaka	14	BAN	Kulaura-Shahbazpur rail link	25	MYA	Upgrading of track between Bago and Dawei
3	BAN	Bhanga-Narai-Jessore broad gauge line	15	BAN	Second bridges at Bhairab Bazaar and Titas	26	MYA	Construction of Kalay- Tamu line
4	BAN	Second rail/road bridge at Kalurhat	16	BAN	2 more lines Dhaka- Tongi and Tongi- Joydevpur	27	NEP	5 new rail links with India
5	BAN	Double tracking Laksham–Akhaura link	17	IND	New line from Maynaguri to Chengrabanda	28	SRI	Phase 2 coastal railway from Matara
6	BAN	New line from Bogra to Sirajganj	18	IND	New from Jibiram to Imphal in Manipur	29	SRI	Improving rail connectivity to three ports
7	BAN	Bridge parallel to Bangabandhu Bridge	19	IND	New line from Dimapur to Kohima	30	SRI	Double tracking Colombo Port line
8	BAN	Double tracking Khulna to Parbutipur	20	IND	Eastern Dedicated Freight Corridor	31	SRI	Upgrading Trincomalee line
9	BAN	Dohazari- Myanmar railway link	21	IND	New line Bhairabi- Sairang	32	THA	Infrastructure rehabilitation
10	BAN	Construction of Khulna–Mongla Port railway	22	IND	New line Dimapur- Tizit	33	THA	Chachoengsao-Klong 19-Kaeng Khoi project
11	BAN	Darshana-Serajganj upgrade and signaling	23	IND	Double tracking New Bongaigaon–Kamkhya	34	THA	Study of Laem Chabang-Dawei link
12	BAN	Bridge parallel to Bangabandhu Bridge						

Maritime Projects

No	Country	Port	No	Country	Port	No	Country	Port
1	BAN	Karnafully Container Terminal at Chittagong	9	IND	Additional harbor cranes at Kolkata	17	SRI	Construction of West Terminal.
2	BAN	Construction of Laldia bulk terminal	10	IND	Elevated expressway into Chennai Port	18	SRI	Phase II of Hambantota Port
3	BAN	Container equipment for New Mooring Container Terminal	11	IND	Chennai-Ennore Port Connectivity Project	19	THA	Development of new coastal terminal
4	BAN	Deep sea port at Sonadia Island	12	MYA	New port facilities at Thilawa special economic zone	20	THA	Development of new rail terminal

continued on next page

Table continued

No	Country	Port		Country	Port		Country	Port
5	BAN	Multipurpose berth at Mongla	13	MYA	Development of new port at Dawei	21	THA	Development of Phase III at Laem Chabang
6	IND	New container port at Diamond Harbor	14	MYA	Deep sea port at Kyaukphyu	22	THA	Development of Thai land bridge
7	IND	Development of Haldia II Dock Complex	15	SRI	Construction of South Terminal			
8	IND	Sagar Island complex	16	SRI	Extension of East Terminal			

Inland Waterway Projects

No	Country	Project		Country	Project		Country	Project
1	IND	Kaladan project connecting Kolkata with its northeastern states via Myanmar	2	MYA	Kaladan River Project	3	MYA	Construction of six new terminals

Aviation Projects


No	Country	Port		Country	Port		Country	Port
1	BAN	New terminal at Dhaka Airport	8	IND	Further development of Delhi Airport	15	NEP	Major development of Kathmandu Airport
2	BAN	Second runway at Dhaka Airport	9	IND	New greenfield airport at Chennai	16	NEP	Development of second international airport
3	BAN	Upgrading of runway at Dhaka Airport	10	MYA	New Hanthawaddy International Airport	17	SRI	Phase II development of Bandaranaike International Airport
4	BAN	Improvement of parking aprons at Dhaka Airport	11	MYA	Upgrading of Yangon Airport	18	SRI	Modifications at Mattala Airport
5	BAN	Redevelopment of Sylhet Airport	12	MYA	Upgrading of Mandalay Airport	19	SRI	Expansion of Mattala Airport
6	BTN	Expansion and development of Paro Airport	13	MYA	Upgrading of Nay Pyi Taw Airport	20	THA	Major development of Suvarnabhumi Airport
7	BTN	New airport at Gelephug	14	NEP	Initial development of Kathmandu Airport	21	THA	Development of Mae Sot Airport

Trade Facilitation Projects

No	Country	Project	No	Country	Project	No	Country	Project
1	BAN	Second rail connected ICD in Dhaka	6	IND	ICP at Jaigoan	11	NEP	ICP at Birgunj
2	BAN	Developments at Benapole and Burimari	7	IND	ICP at Petrapole	12	NEP	ICP at three other borders
3	BAN	Bhomra ICD	8	MYA	Kanchanaburi/Baan Phu Nam Ron border crossing	13	SRI	Cargo village at Peliyagoda
4	BTN	New dry port at Phuentsholing	9	MYA	Upgrade border crossing at Tachileik			
5	BTN	ICD at Pasakha Industrial Estate and access road	10	MYA	Yangon/East Dagon ICD			

BAN = Bangladesh, BTN = Bhutan, ICD = inland container depot, ICP = integrated check post, IND = India, MYA = Myanmar, NEP = Nepal, NH = National Highway, SRI = Sri Lanka, TF = trade facilitation, THA = Thailand.

APPENDIX 2 Sample Monitoring Framework





= development phase completed

= project underway

= development completed

C = completed

U = under development/construction